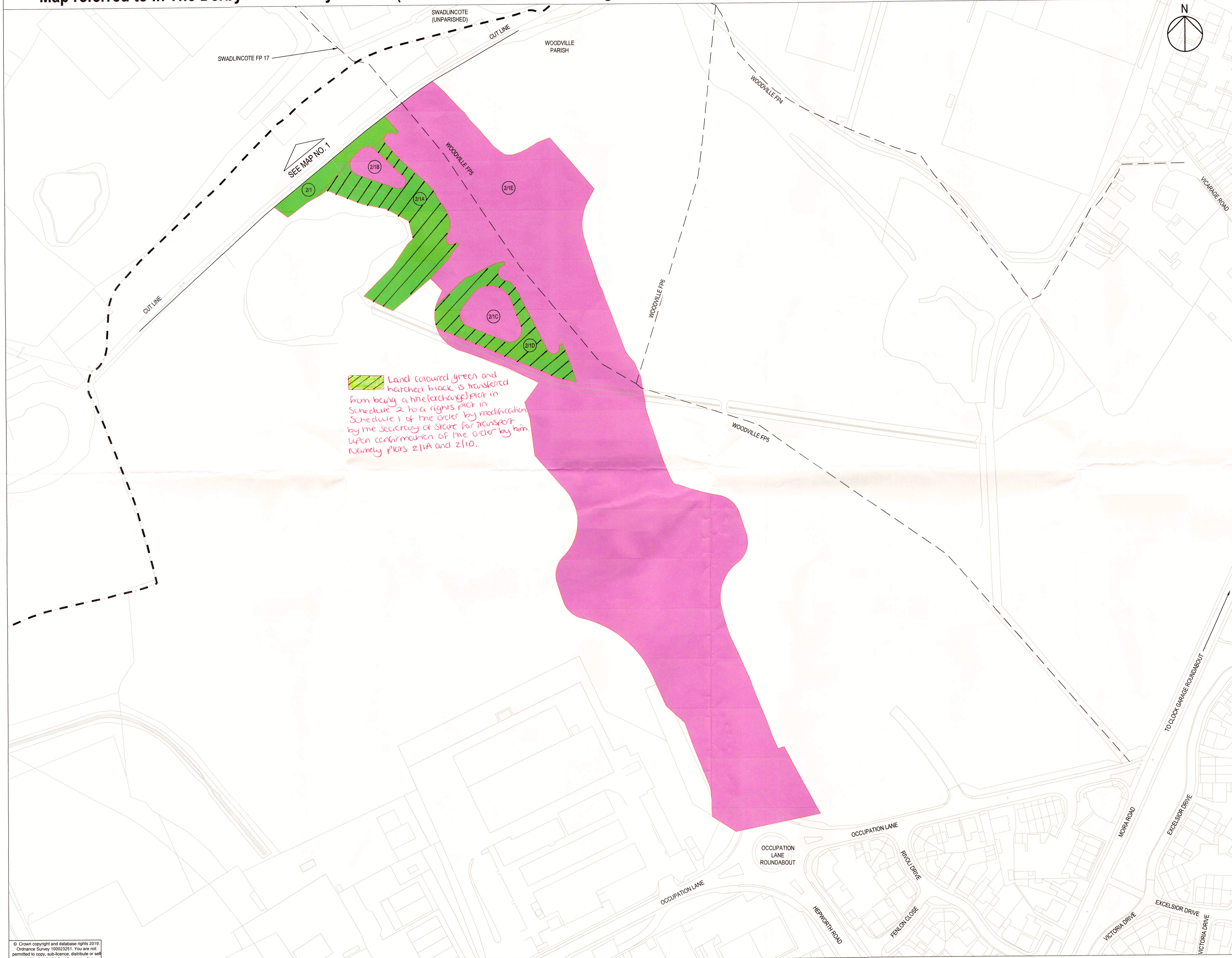

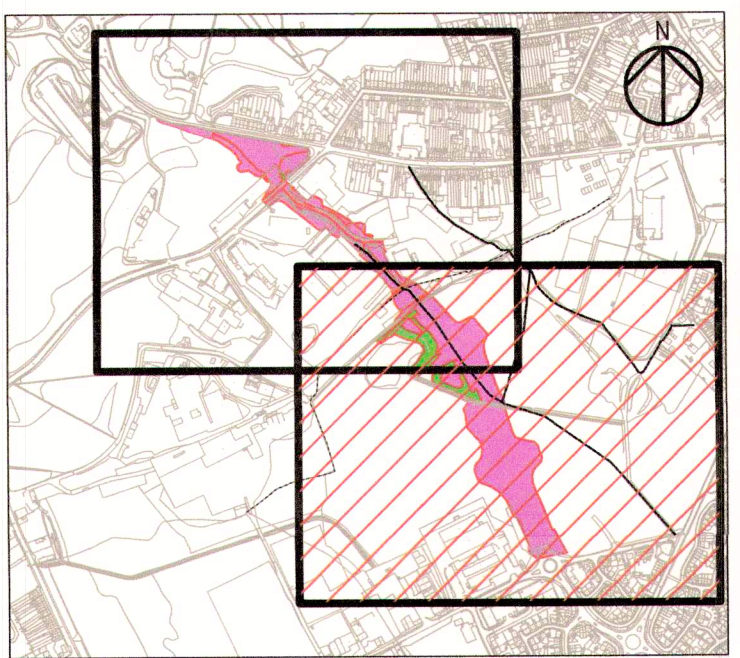


**Map referred to in The Derbyshire County Council (Woodville to Swadlincote Regeneration Route) (Classified Unnumbered Road) Compulsory Purchase Order 2019**



 Land coloured green and hatched black is transferred from being a (hire/changed) plot in Schedule 2 to a rights plot in Schedule 1 of the order by modification by the Secretary of State for transport upon confirmation of the order by him. Namely plots 211A and 211D.







**SHEET LOCATION PLAN NOT TO SCALE**




**NOTES:**


1. Order under sections 239, 240, 246, 250 and 260 of the Highways Act 1980.

KEY:

 Title  
 Rights  
 Exchange Land  
 Parish Boundary  
 Public Right of Way  
 Land transferred from title(exchange) prior in Schedule 2 to rights prior in Schedule 1 of the order.



SCALE 1:1000 @ A1 (UNLESS STATED OTHERWISE)



**MIKE ASHWORTH**  
Strategic Director – Economy, Transport and Environment

THE DERBYSHIRE COUNTY COUNCIL  
(WOODVILLE TO SWADLINCOTE  
REGENERATION ROAD)  
(CLASSIFIED UNNUMBERED ROAD)  
COMPULSORY PURCHASE ORDER 2019

### OCCUPATION LANE, PUBLIC FOOTPATHS AND OTHER ALTERATIONS

MAP NO. 2

THE COMMON SEAL of THE DERBYSHIRE COUNTY COUNCIL  
was hereunto affixed in the presence of

Principal Solicitor 

Dated this 4<sup>th</sup> day of June 2019

Drawing Number

WMJ-AEC-XX-XX-DB-CE-00037

Number in Seal  
Book 2019 / 579