

DERBYSHIRE AND DERBY MINERALS LOCAL PLAN

**Towards a Minerals Local Plan:
Spring 2018 Consultation**

**Site Allocations:
Revised Initial Site Assessment Maps
Ashwood Dale**

December 2017

The following Maps are for use in conjunction with the Revised Initial Site Assessment

Map 1: Site Plan including resource information

Map 2: Public Rights of Way

Map 3: Noise Indicator Zones

Map 4: Dust Indicator Zones

Map 5: Transport

Map 6: Flood Zones and Groundwater Source Protection Zones

Map 7: Important Aquifer Zones

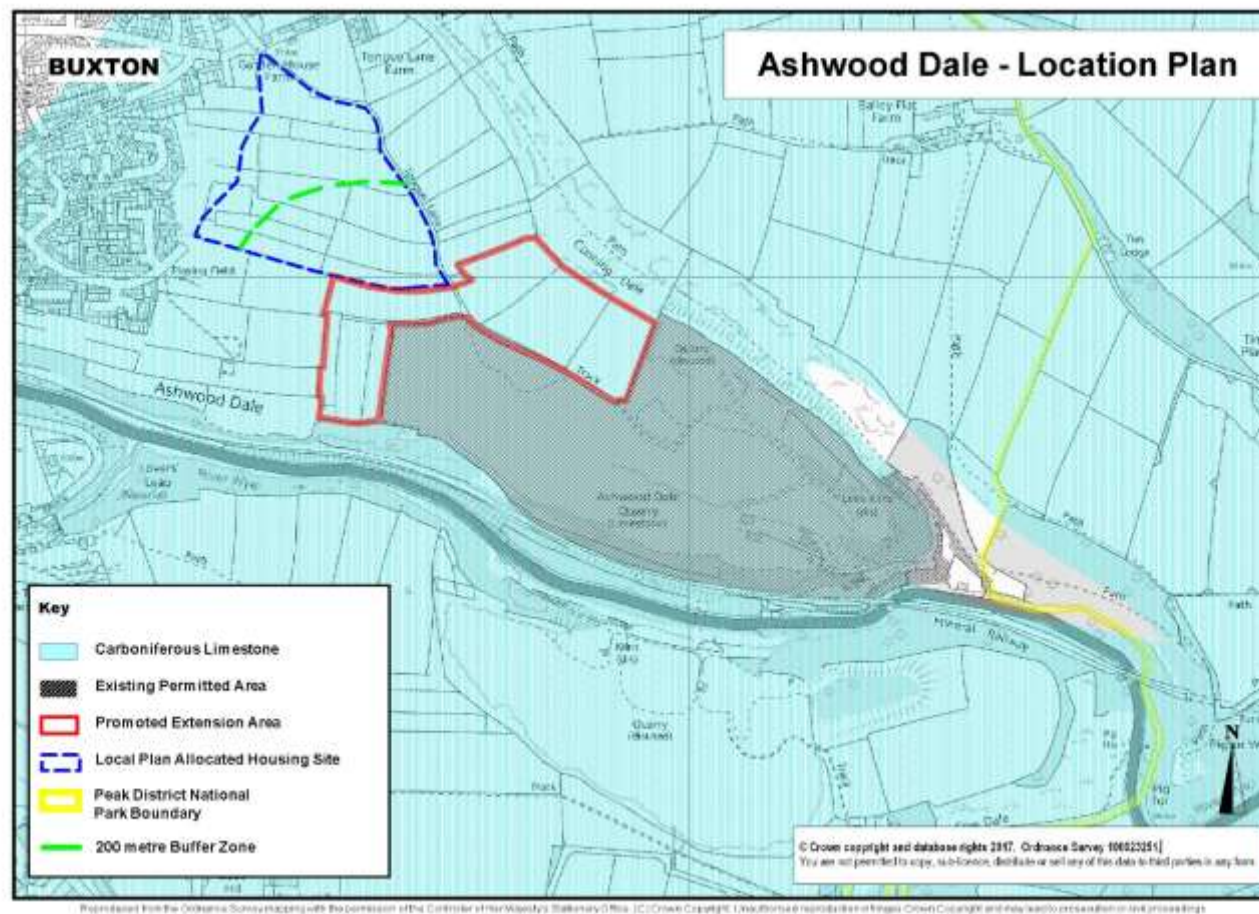
Map 8: Ecological Assets

Map 9: Landscape Character Areas

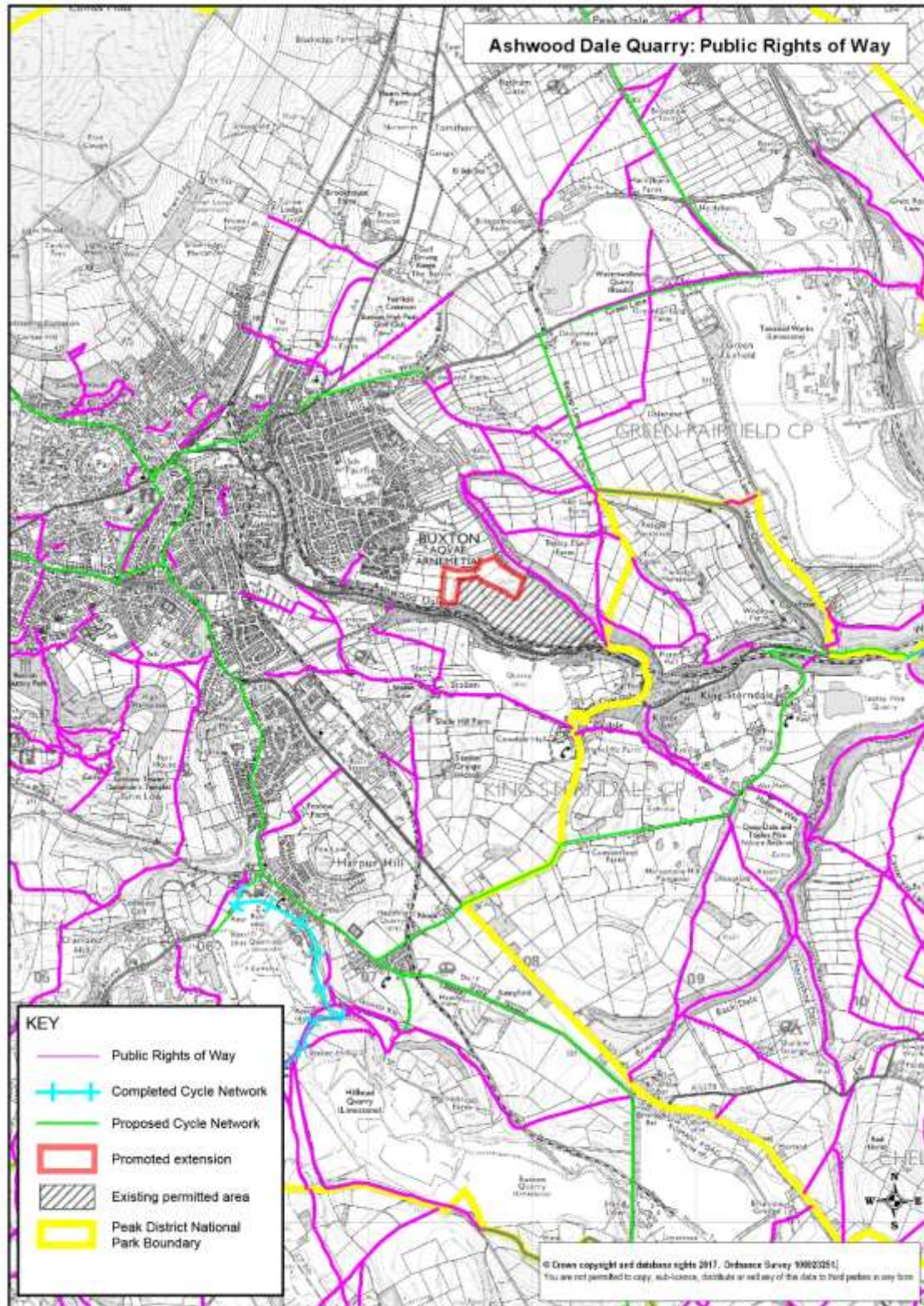
Map 10: Heritage Assets

Map 11: Predictive Agricultural Land Classification

Map1: Site Plan including resource information

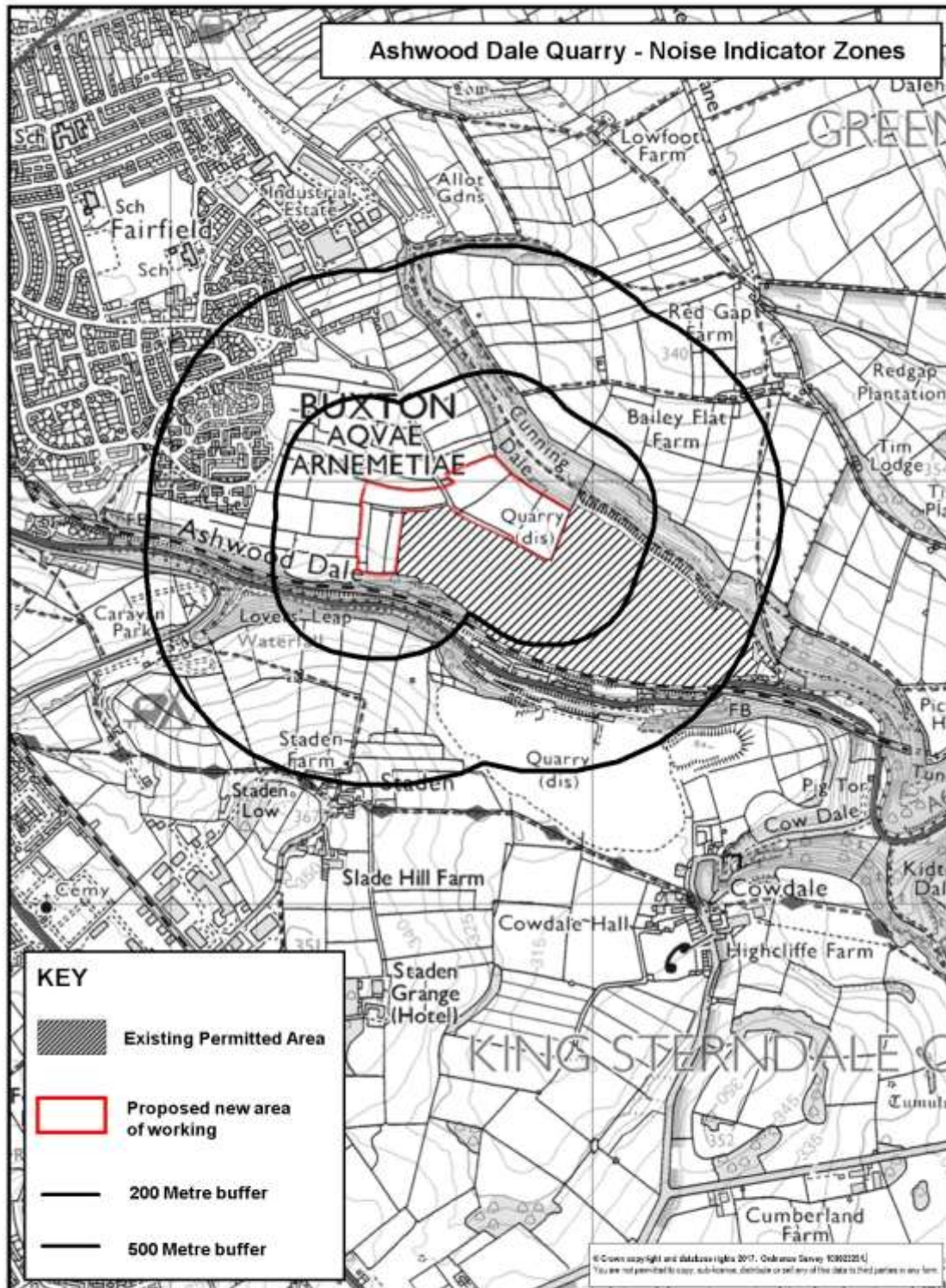


Map 2: Public Rights of Way

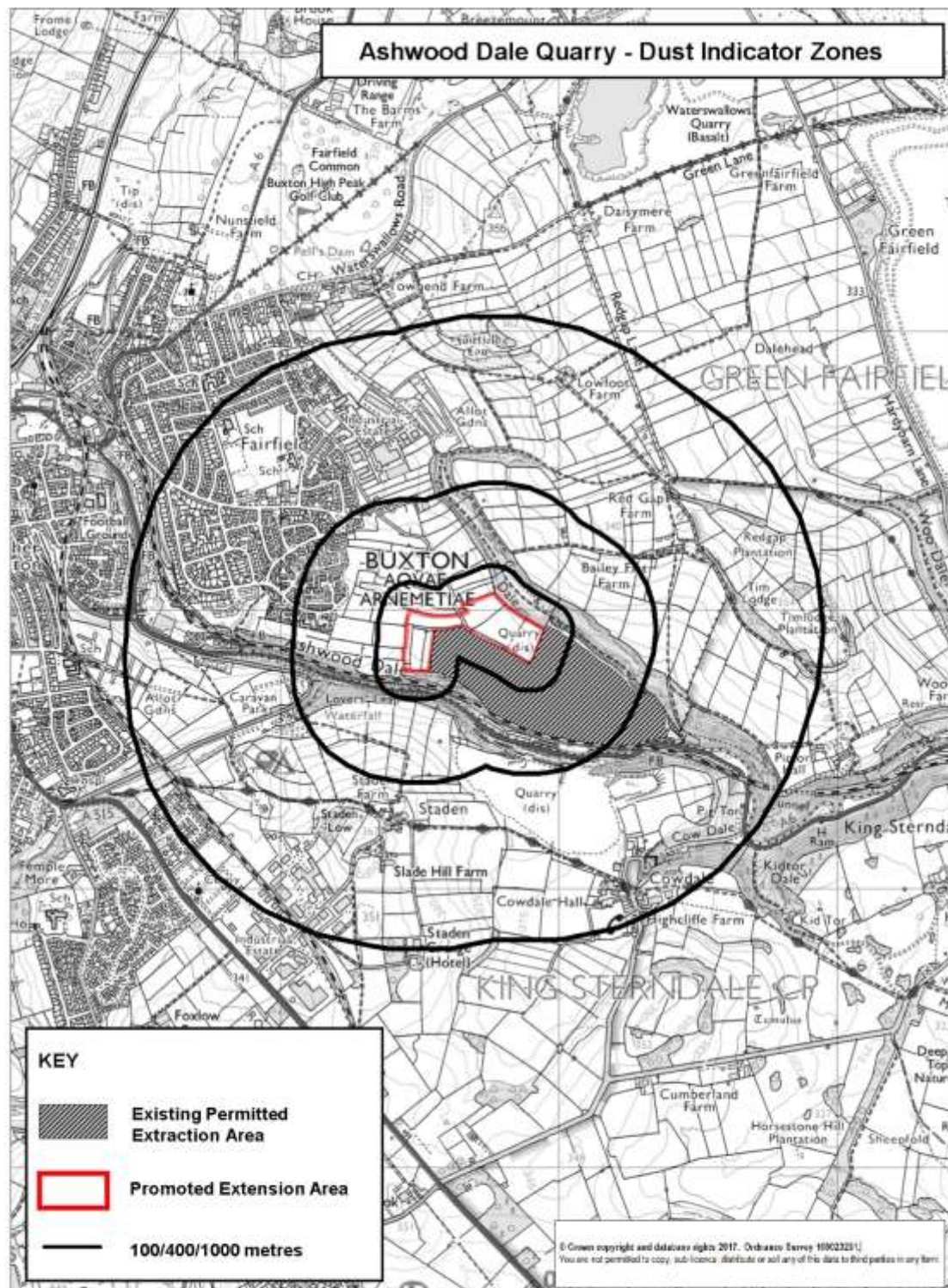


Reproduced from the Ordnance Survey mapping with the permission of the Controller of Her Majesty's Stationary Office. (C) Crown Copyright.
Unauthorised reproduction infringes Crown Copyright and may lead to prosecution or civil proceedings.

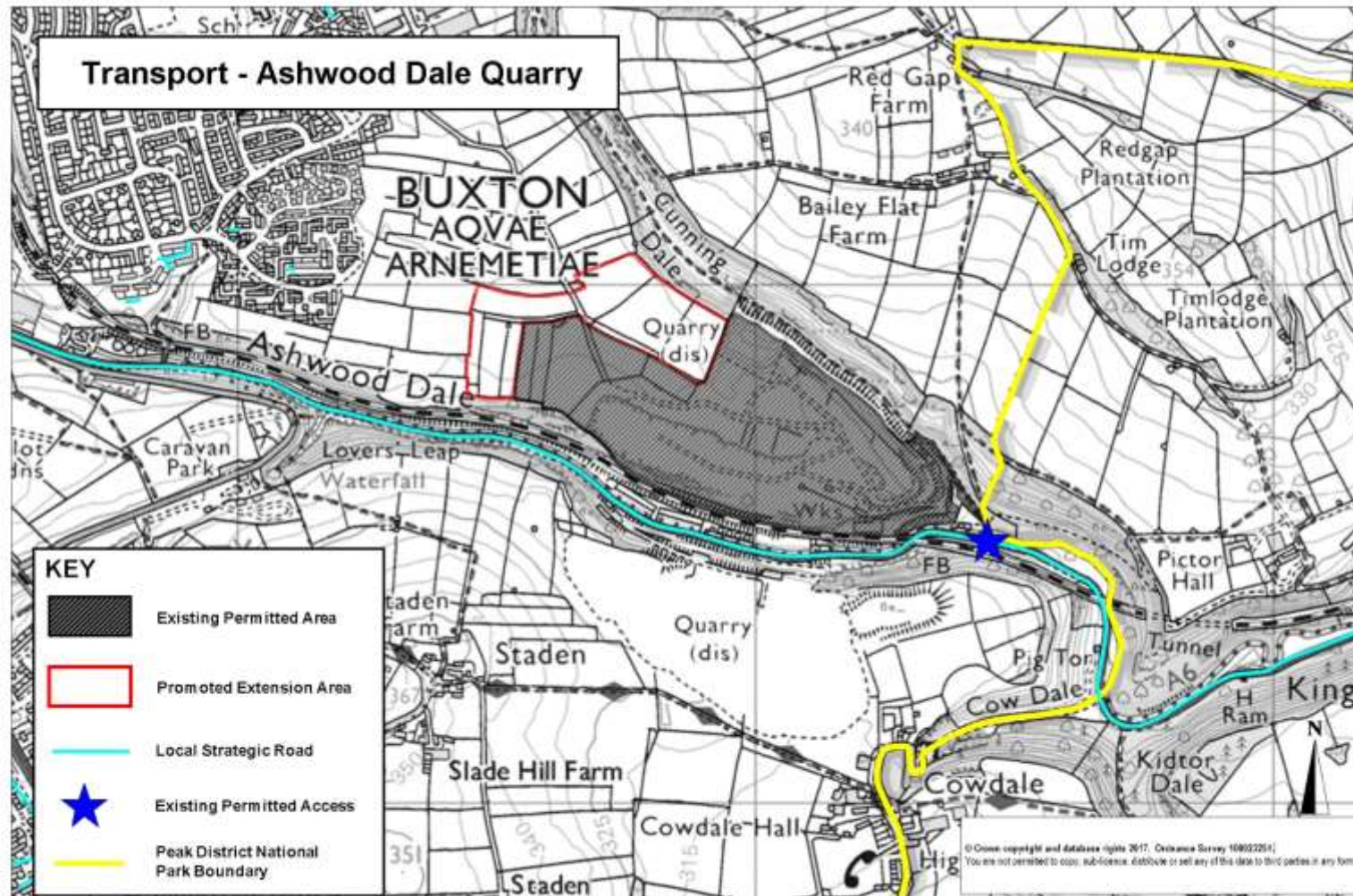
Map 3: Noise Indicator Zones



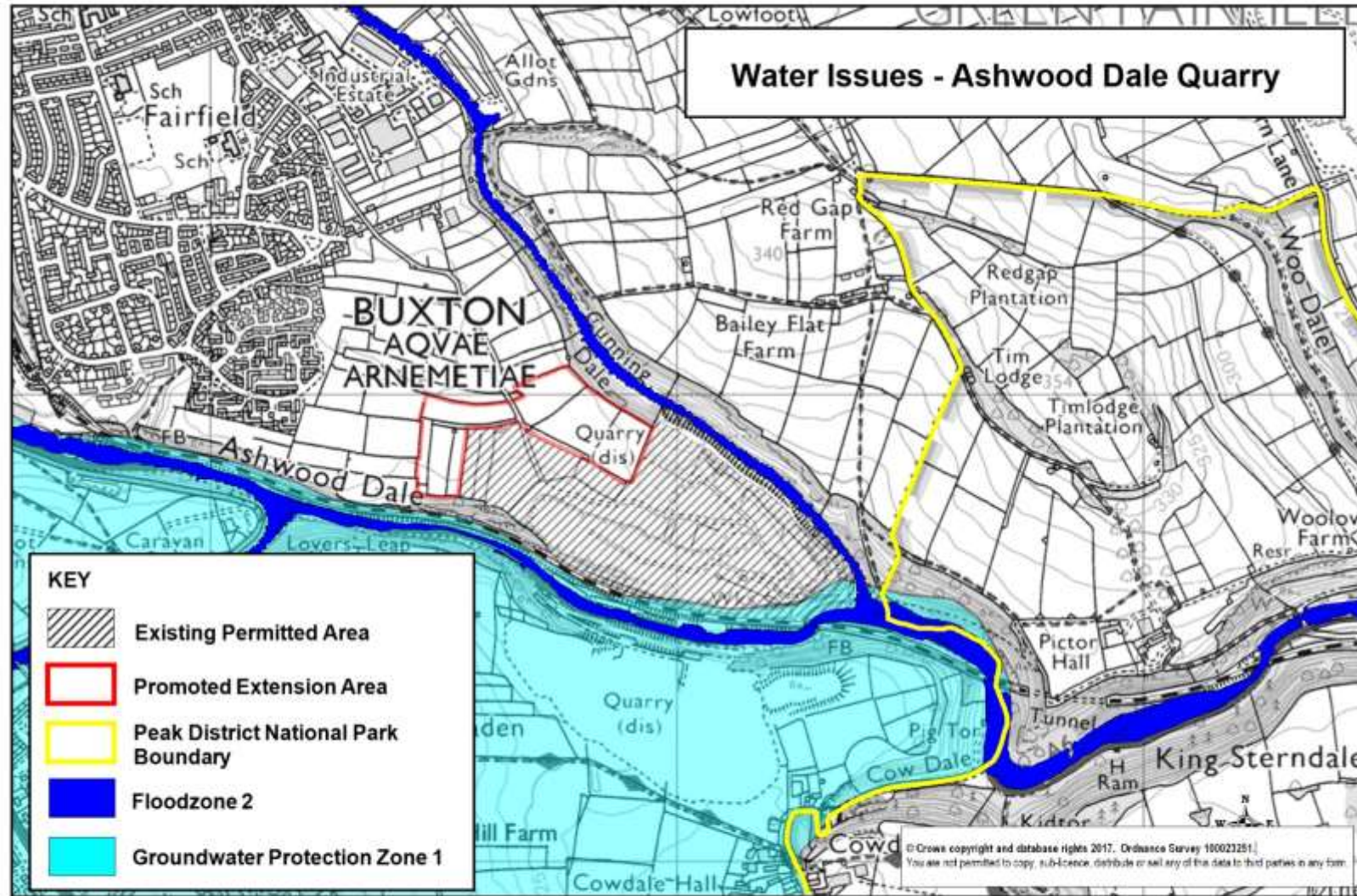
Map 4: Dust Indicator Zones



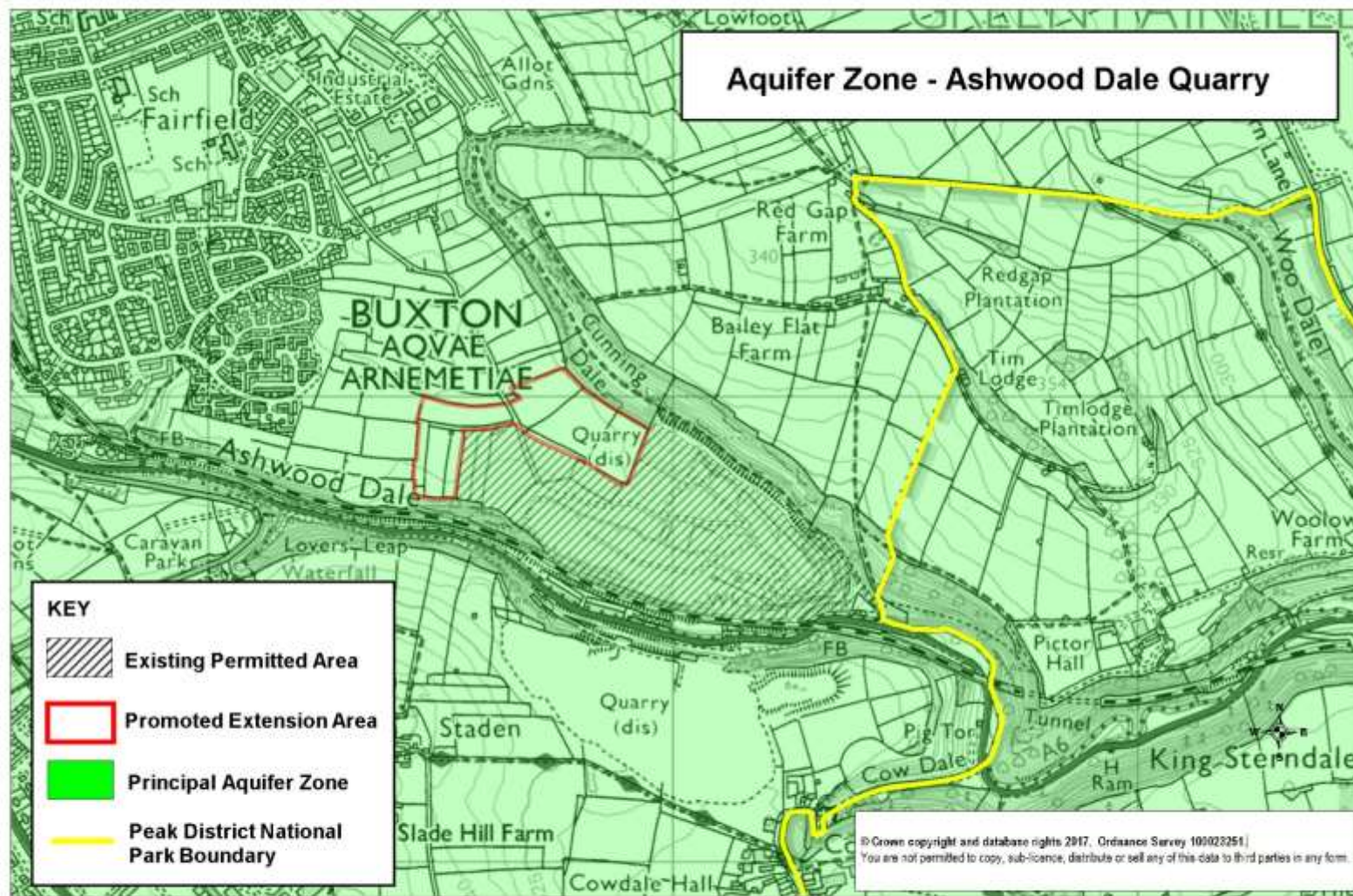
Map 5: Transport



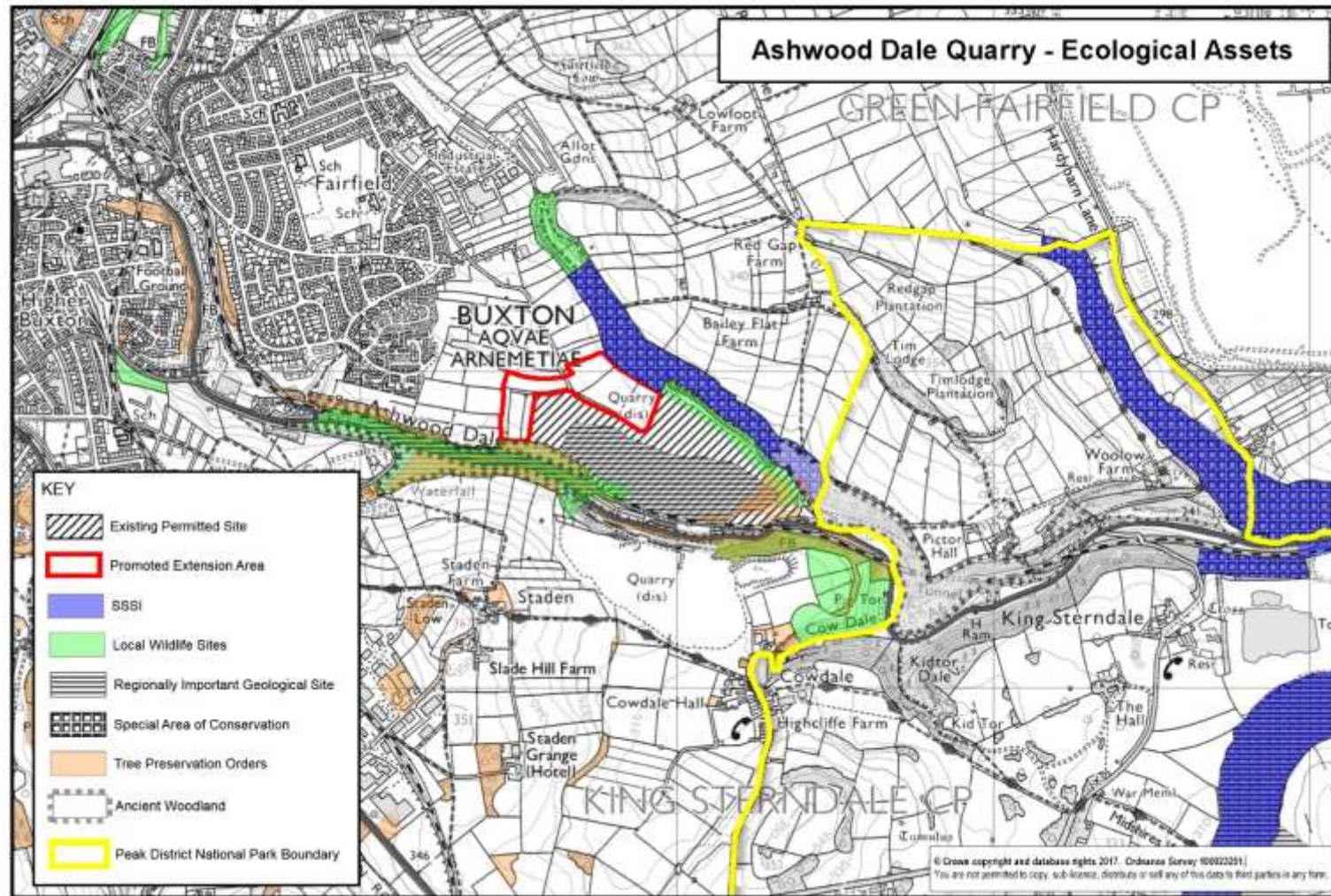
Map 6: Flood Zones and Groundwater Source Protection



Map 7: Important Aquifer Zones

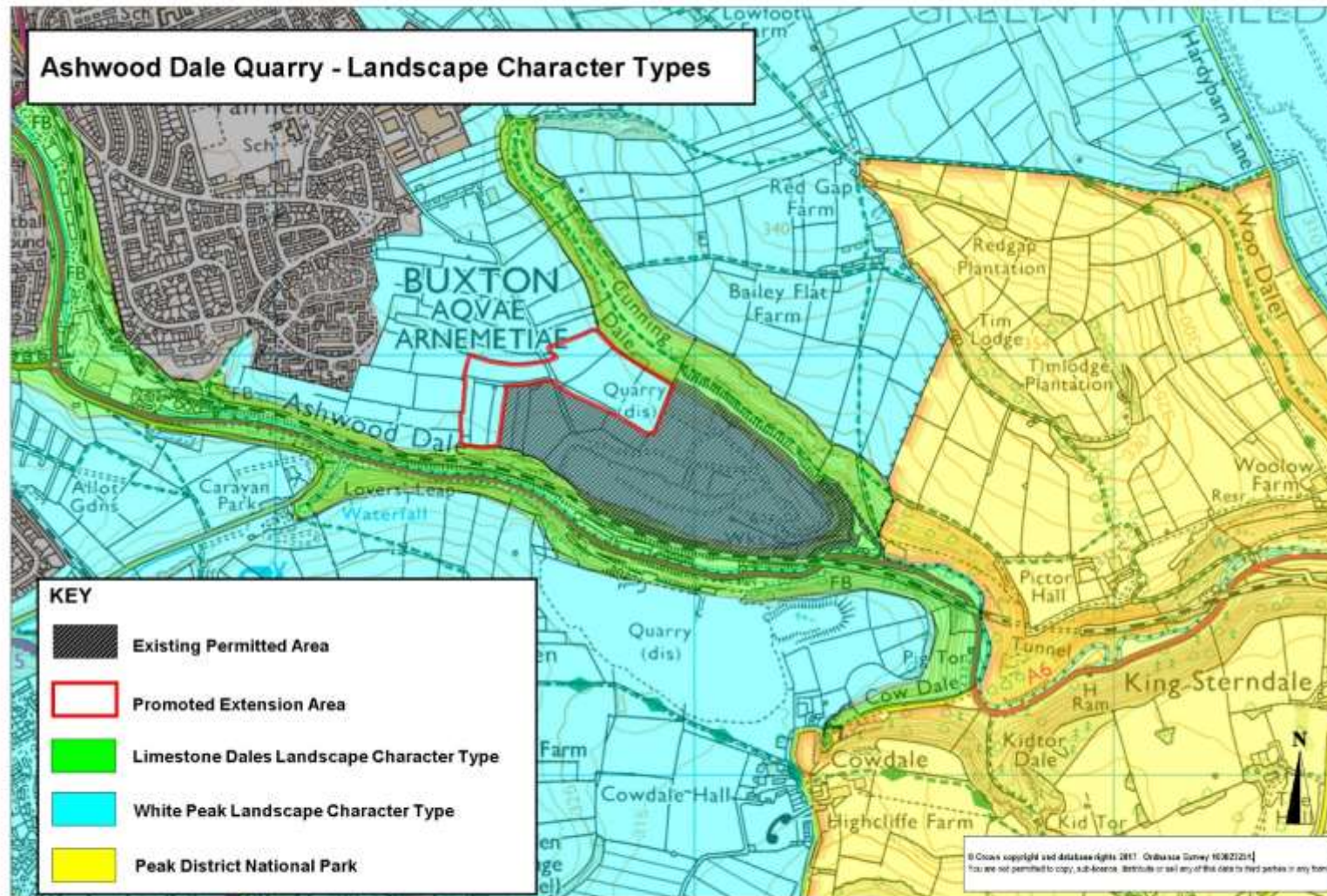


Map 8: Ecological Assets

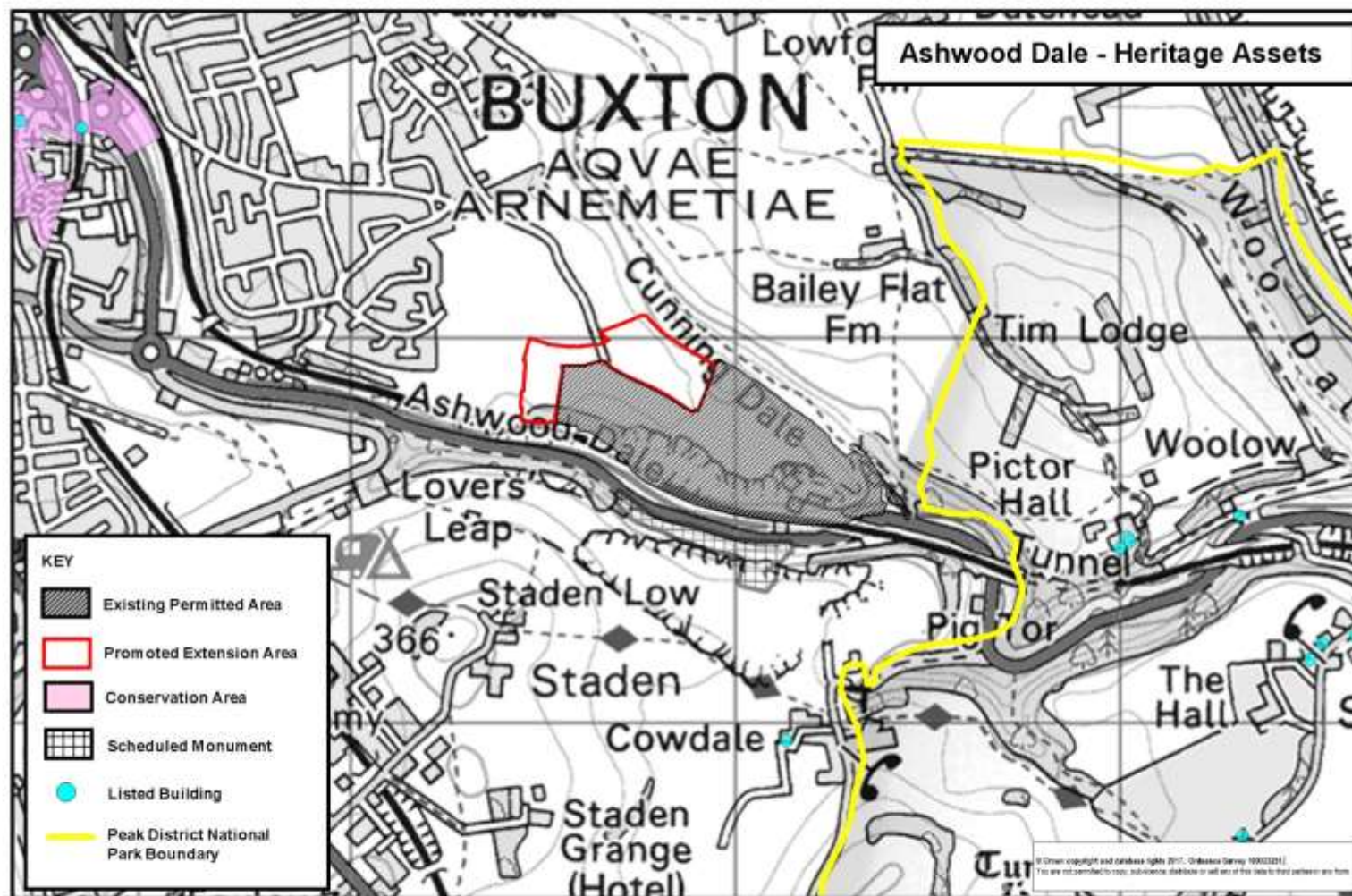


Reproduced from the Ordnance Survey mapping with the permission of the Controller of Her Majesty's Stationery Office. (C) Crown Copyright. Unauthorised reproduction infringes Crown Copyright and may lead to prosecution or civil proceedings.

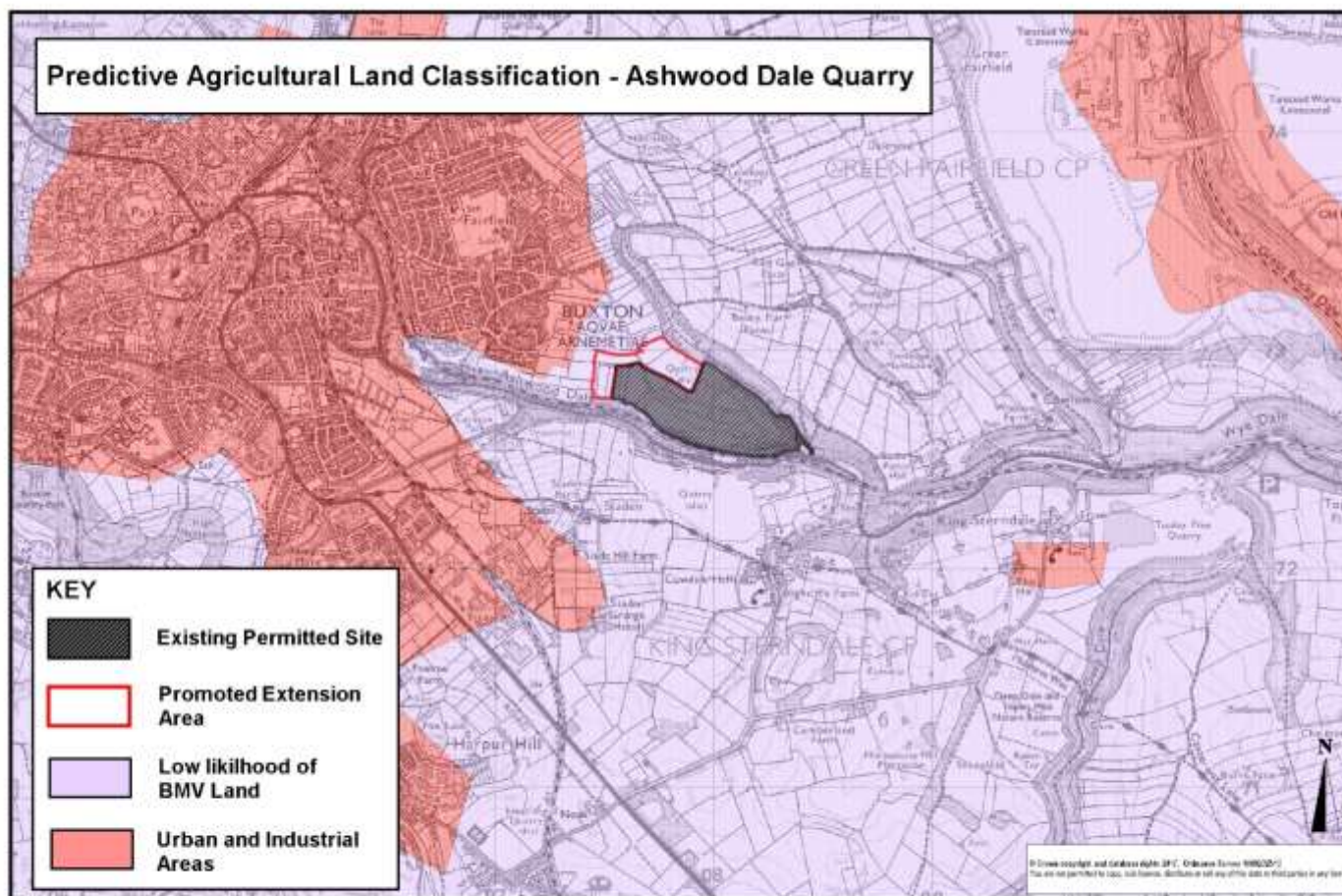
Map 9: Landscape Character Areas



Map 10: Heritage Assets



Map 11: Predictive Agricultural Land Classification



Reproduced from the Ordnance Survey Mapping with the permission of the Controller of Her Majesty's Stationery Office. (C) Crown Copyright. Unauthorised reproduction infringes Crown Copyright and may lead to prosecution or civil proceedings.